## THE CORPORATION OF THE CITY OF NORTHH BAY

#### BY-LAW NO. 113-70

#### BEING A BY-LAW TO AUTHORIZE CONSTRUCTION OF WATERMAINS AND SERVICE CONNECTIONS ON CERTAIN STREETS IN THE CITY OF NORTH BAY.

WHEREAS it has been duly declared by Declaratory By-law No. 112-70 of the Corporation of the City of North Bay passed by a vote of two-thirds of all the members of Council, that it is desirable that the construction of watermains and service connections as set out in Schedule "A" hereto annexed, shall be undertaken as a local improvement;

AND WHEREAS notice of the intention of the Council to undertake such work was duly published more than 21 days prior to the passing of this by-law;

AND WHEREAS the Council has caused to be made the reports, estimates and statements required for the undertaking of the said works.

NOW THEREFORE THE COUNCIL OF THE CORPORATION OF THE CITY OF NORTH BAY HEREBY ENACTS AS FOLLOWS:

1. THAT watermains and service connections be constructed on the streets set out in Schedule "A" hereto annexed at the estimated cost as set out in the same Schedule, as provided by plans and specifications furnished by the Engineer for the Corporation of the City of North Bay, as a local improvement under the provisions of The Local Improvement Act, R.S.O. 1960, and more particularly Section 8 thereof.

2. THAT the Engineer of the Corporation do forthwith make such plans, profiles and specifications and furnish such information as may be necessary for the making of a contract for the execution of the work.

3. THAT the work shall be carried out and executed under the superintendence and according to the directions and orders of the Corporation's Engineers.

4. THE Mayor and Clerk are hereby authorized to cause a contract for the construction of the work to be made and entered into with some person or persons, firm or corporation subject to the approval of this Council to be declared by resolution.

5. THAT the Mayor or Deputy Mayor and the Treasurer of the City of North Bay are hereby authorized to borrow from time to time from any bank or person by way of promissory note or notes temporary advances of money to meet the cost of construction as aforesaid pending the completion thereof and pending the issue and sale of the debentures hereinafter referred to but in no event shall the aggregate of such borrowings exceed the amount limited in this By-law.

6. THE special assessment shall be paid by twenty (20) equal annual instalments of principal and interest.

7. THE debentures to be issued for the loan to be effected to pay for the cost of the work when completed shall bear interest at such rate as Council shall determine and be made payable within twenty (20) years on the instalment plan. -2-

8. ANY person whose lot is specially assessed may commute for a payment in cash the special rate imposed thereon, by paying the portion of the cost of construction assessed upon such lot, without interest forthwith after the special assessment roll has been certified by the Clerk.

READ A FIRST TIME IN OPEN COUNCIL THIS 28th DAY OF SEPT., 1970. READ A SECOND TIME IN OPEN COUNCIL THIS 28th DAY OF SEPT. 1970. READ A THIRD TIME IN OPEN COUNCIL AND FINALLY ENACTED AND PASSED THIS 11TH DAY OF JANUARY, XXXX.1971.

MAYOR TETE SUNTRETTONY

THIS IS SCHEDULE "A" TO BY-LAW NO. 113-70 OF THE CORPORATION OF THE CITY OF NORTH BAY

#### DESCRIPTION OF WORK:

A 6" diameter watermain and service connections on Johnson Road from Parcel 6555 to Trout Lake Road.

DESCRIPTION OF LAND TO BE SPECIALLY ASSESSED:

| Part of Parcel | 731                 |    |
|----------------|---------------------|----|
| All of Parcels | 6555, 3980 and 3979 | 79 |

#### DESCRIPTION OF WORK:

A 6" diameter watermain and service connections on Trout Lake Road from Johnson Road to Giroux Street

DESCRIPTION OF LAND TO BE SPECIALLY ASSESSED:

| A11 | of | Lots | l to  | 7 inclusive    | Plan M=85 |
|-----|----|------|-------|----------------|-----------|
| A11 | of | Lots | 9 to  | 12 inclusive   | Plan M-85 |
| All | of | Lots | 18 to | o 32 inclusive | Plan M-85 |

#### DESCRIPTION OF WORK:

A 5" diameter watermain and service connections on Giroux Street from Trout Lake Road to Lot 15.

DESCRIPTION OF LAND TO BE SPECIALLY ASSESSED:

| Lot 12 (flankage)  |              | Plan M-85 |
|--------------------|--------------|-----------|
| All of Lots 13, 14 | 4 and 15     | Plan M-85 |
| Part of Parcels 61 | 425 and 3156 | Plan M-85 |

## DESCRIPTION OF WORK:

A 6" diameter watermain and service connections on Lindsay Street from Trout Lake Road to Lot 16.

DESCRIPTION OF LAND TO BE SPECIALLY ASSESSED:

| A11  | of   | Lot   | 7   | (flankage) | Plan | M-85         |
|------|------|-------|-----|------------|------|--------------|
| A11  | of   | Lot   | 8   | _          | Plan | M-85         |
| A11  | of   | Lot   | 9   | (flankage) | Plan | M <b>-85</b> |
| A11  | of   | Lot   | 17  |            | Plan | M-85         |
| Part | t of | E Lot | : 1 | .6         | Plan | M-85         |
|      |      |       |     |            |      |              |

TOTAL ESTIMATED COST

Ξ

DESCRIPTION OF WORK:

A 6" diameter watermain and service connections on Birch Street from Premier Road to Lot 25.

# DESCRIPTION OF LAND TO BE SPECIALLY ASSESSED:

| Lots 16 to 25 inclusive<br>Part of Lot 31<br>Lots 32 to 34 inclusive<br>Lot 35 (flankage) | Plan M-206<br>Plan M-206<br>Plan M-206<br>Plan M-206<br>Plan M-206 |
|---|--|
|   |  |

TOTAL ESTIMATED COST

# DESCRIPTION OF WORK:

A 6" diameter watermain and service connections on Wickstead Avenue from Sage Road to Mann Street.

DESCRIPTION OF LAND TO BE SPECIALLY ASSESSED:

| All of Lots | 103 | to | 114 | inclusive | Plan | M-188 |
|-------------|-----|----|-----|-----------|------|-------|
| Part of Lot | 115 |    |     |           | Plan | M-188 |
| All of Lots |     | to | 174 | inclusive |      | M-188 |
| Part of Lot | 1/2 |    |     |           | Plan | M-188 |

TOTAL ESTIMATED COST

\$ 6,025.80

= \$ 8,088.85

=



H 1594-70

#### ONTARIO MUNICIPAL BOARD

IN THE MATTER OF Section 64 of The Ontario Municipal Board Act, (R.S.O. 1960, c. 274), and

Section 8 of The Local Improvement Act, (R.S.O. 1960, c. 223)

- and -

IN THE MATTER OF an application by The Corporation of the City of North Bay for approval of the construction of certain watermains and private service connections in accordance with its council's notice of intention first published on the 2nd day of October, 1970, and pursuant to Section 4 of The Local Improvement Act, and of the borrowing of the sum of \$47,062.95, being the estimated cost thereof

BEFORE:

J. A. KENNEDY, Q.C. Chairman

- and -

A. VAN EVERY, Q.C. Member WEDNESDAY, the 16th day of DECEMBER, 1970

UPON THE APPLICATION of The Corporation of the City of North Bay for approval of the construction of the watermains and private service connections described in Schedule "A" attached hereto and of the borrowing of the sum of \$47,062.95, being the estimated cost thereof, and upon reading the material filed;

THE BOARD ORDERS, under and in pursuance of the legislation hereinbefore referred to, and of any and all other powers vested in the Board, that this application be and the same is hereby granted, and that the corporation may now proceed with the said undertaking at a total cost not to exceed \$47,062.95 and for such purpose may pass all requisite by-laws, including by-laws providing for the issue of




H 1594-70

ONTARIO MUNICIPAL BOARD


- 2 -

debentures in a principal amount not exceeding \$47,062.95, repayable over a term of not more than twenty years, and may borrow money to the extent sufficient to provide an amount not exceeding \$47,062.95 therefor, provided:

- 1. that the corporation may borrow the whole or any part of the said sum of \$47,062.95 as required pending receipt of subsidies and the sale of debentures, or the receipt of moneys from any other source, and
- 2. that the corporation in exercising any of its powers approved by this order shall comply with all statutory and other legal requirements related thereto.



ACTING SECRETARY





# ONTARIO WATER RESOURCES COMMISSION

# WATER WORKS APPROVAL

of .....CITY OF NORTH BAY.....

has submitted to the Ontario Water Resources Commission plans, specifications and an engineer's report of the proposed works hereinafter referred to, together with such information as the Commission has required and has applied for approval of:-


watermains to be constructed as follows:

| STREET           | FROM                                | <u>T0</u>                             |
|------------------|-------------------------------------|---------------------------------------|
| Johnson's Road   | Approx. 640' S. of<br>Norman Avenue | Trout Lake Road                       |
| Trout Lake Road  | Johnson's Road                      | Giroux Street                         |
| Giroux Street    | Trout Lake Road                     | Approx. 320' N. of<br>Trout Lake Road |
| Lindsay Street   | Trout Lake Road                     | Approx. 250' N. of<br>Trout Lake Road |
| Birch Street     | Premier Road                        | Approx. 380' W. of<br>Premier Road    |
| Wickstead Avenue | Approx. 180' W. of<br>Sage Road     | Mann Street                           |

including service connections from the distribution main to the street line, at a total estimated cost, including engineering and contingencies, of FORTY SEVEN THOUSAND, SIXTY TWO DOLLARS AND NINETY FIVE CENTS (\$47,062.95).

**Now Therefore** this is to certify that the Commission after due enquiry has approved the said proposed works under Section 30 of The Ontario Water Resources Commission Act, 1960.

DATED AT TORONTO this ..... 2nd ..... day of ..... December ...... 19 70.



Chairman

Assistant General Manager



Н 1594-70

#### ONTARIO MUNICIPAL BOARD

# SCHEDULE "A"

# to the order of The Untario Municipal Board made on the 16th day of December, 1970

# Construction of <u>WATERMAINS</u> on:

j.

. . .

| 1.  | JOHNSON ROAD from Farcel 6555 to<br>Trout Lake Road          | ) |             |
|-----|--|---|-------------|
| 2.  | <u>TROUT LAKE ROAD</u> from Johnson<br>Road to Giroux Street | ) |             |
| 3.  | <u>GIRCUX STREET</u> from Trout Lake<br>Road to Lot 15       | ) |             |
| 4.  | LINDSAY STREET from Trout Lake<br>Road to Lot 16             | ) | \$31,677.80 |
| 5.  | BIRCH STREET from Premier Road to<br>Lot 25                  | ) | 7,114.80    |
| 6.  | <u>WICKSTEAD EVENUE</u> from Sage Road to<br>Mann Street     | ) | 6,025.80    |
| PhI | VATE SERVICE CONNECTIONS on:                                 |   |             |
| 7.  | <u>JUHNSUN RUAD</u> from Farcel 6555 to<br>Trout Lake Road   | ) |             |
| 8.  | TROUT LAKE RUAD from Johnson<br>Road to Giroux Street        | ) |             |
| 9.  | <u>GIRGUX STREET</u> from Trout Lake<br>Road to Lot 15       | ) |             |
|     |  |   |             |

10. LINDSAY STREET from Trout )
Lake Road to Lot 16
\$1,270.50
11. BIRCH STREET from Premier Road )
to Lot 25
974.05

Total estimated cost

\$47,062.95